



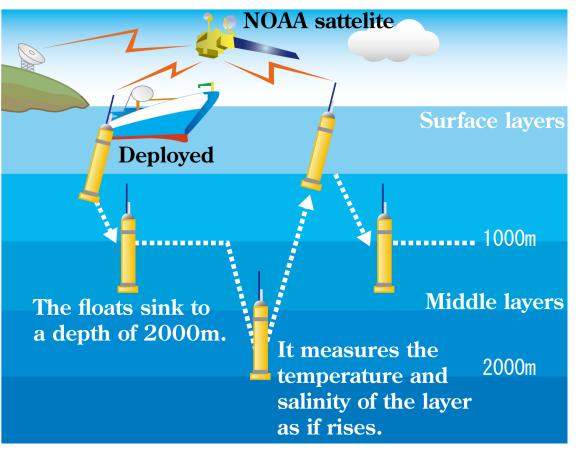
# Present Status of Ocean Observation - GCOS oriented projects in blue water -Overview of Argo and Repeat Hydrography

Takeshi KAWANO JAMSTEC



# What is Argo Float?

#### The centerpiece of the in-situ ocean observing system in GEO&GEOSS



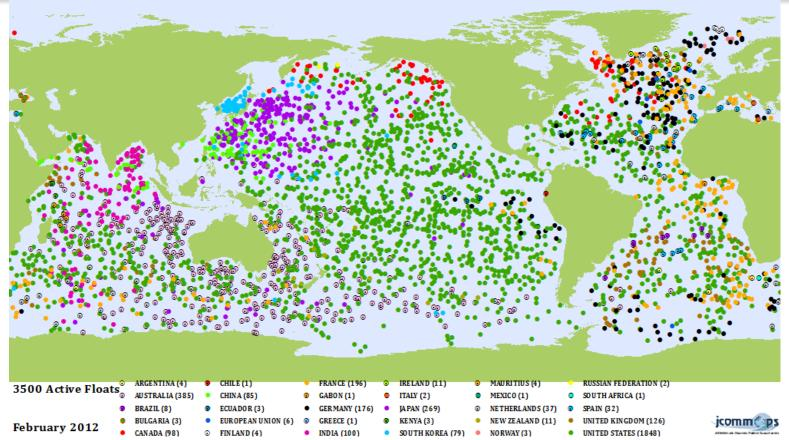
Argo float is battery-powered autonomous floats which can observe vertical profile of temperature and salinity in realtime.

#### The operation:

The float descends to a certain (programmed) depth, typically 1000m, and then descends to 2000m to start the measurement of temperature and salinity profile. When it comes to the surface, data is transmitted by satellite.

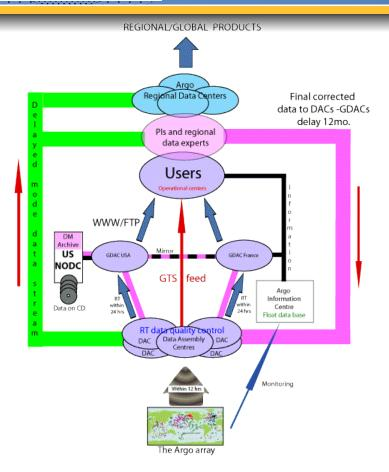


## **Active Floats Map**



Core mission of the international Argo project is to deploy floats in the world ocean to obtain temperature and salinity profile from roughly every 3 degrees every 10 days. Required number of floats is 3,000 between 60°S and 60°N.This was accomplished in 2007 by the international collaboration. Today, 3,500 floats are operated in the world Oceans.

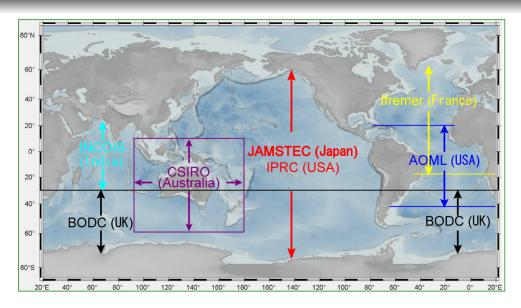
**Two Kinds of Data Flow** 



EARTH OBSERVATIONS

**GROUP ON** 

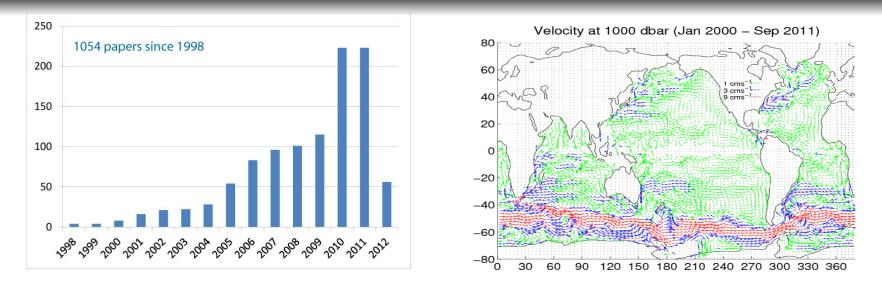
All data are relayed and made publicly available within hours after collection. The initial QC'ed data are passed to Argo's two Global Data Assembly Centers (GDACS) in Brest, France and Monterey, California.



In the Pacific, JAMSTEC runs the Pacific Argo Regional Center (PARC) in cooperation with CSIRO/Australia and IPRC/US. PARC is responsible for supervising the quality control level of Argo data observed in the Pacific. PARC is also creating useful products and exhibiting them on its website as providing high quality data to users.



# **Contribution to Society**



Argo project is well designed and works well.

- •Contribution to scientist.  $\rightarrow$  more than 1000 papers.
- ·Valuable products are published such as horizontal distribution of velocity.
- Data from Argo Array is crucial to assimilation.
- •GTS data has been used by operational agencies such as meteorological agencies, fishery agencies and so on.



# Challenge

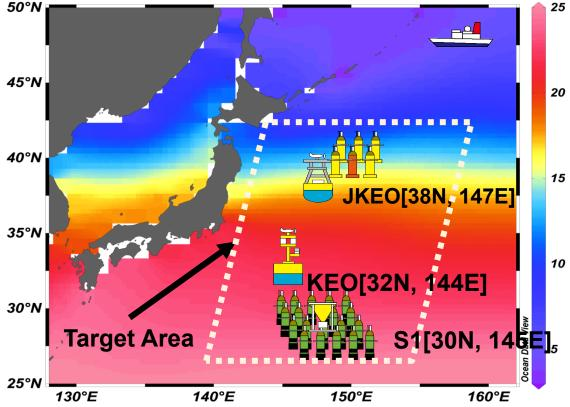
Western North Pacific Integrated Physical-Biogeochemical Observation Experiment (INBOX)

Bio-Argo deployment

25 Apex floats with DO sensor in 150x150 km

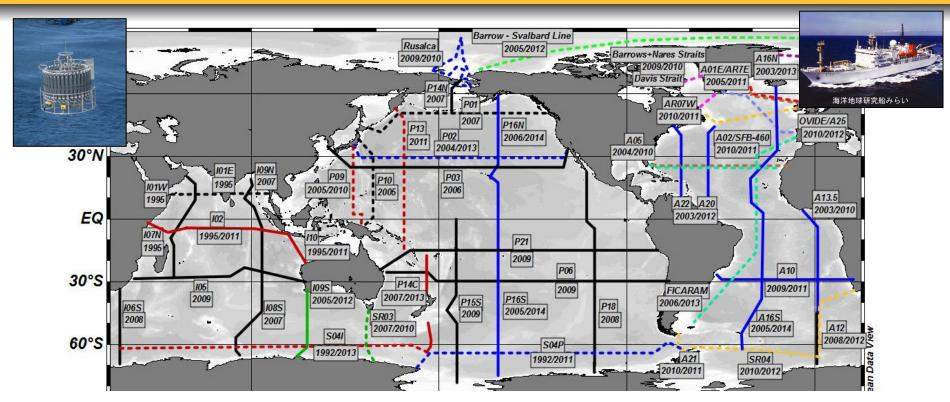
Sediment trap mooring at 30N 145E with ADCP at 200m and 40°N CTD on the sediment trap observes 0-200m once per day

#### Temperature [degC] Sea Surface





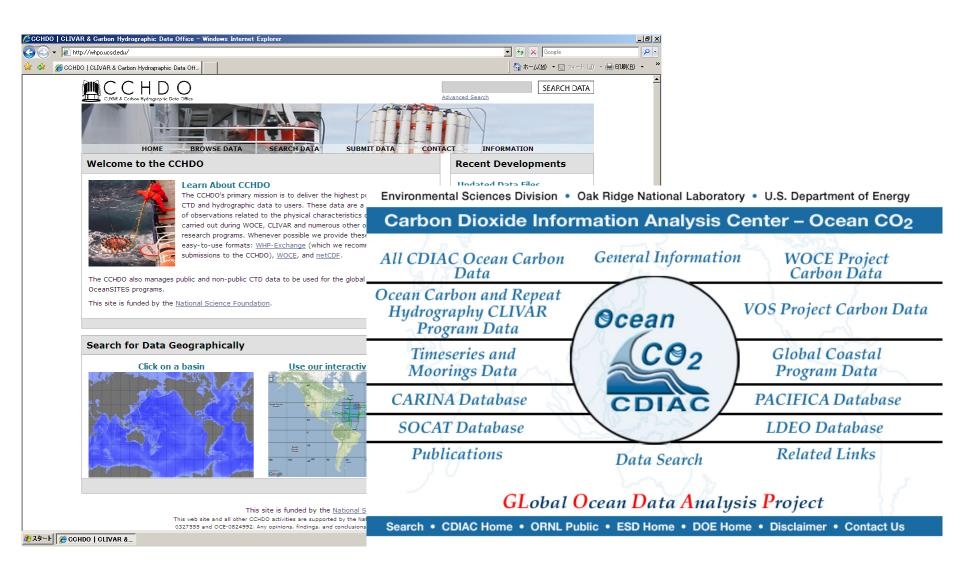
# **Repeat Hydrography**



Ship-based hydrography remains the only method for obtaining high-quality, high spatial and vertical resolution measurements of a suite of physical, chemical, and biological parameters over the full water column. The task of the Repeat Hydrography Programme is to observe the ocean with high-quality measurements from the surface to the bottom along historical (WOCE) hydrographic lines. To cover the global ocean, the program GO-SHIP is conducted with the framework of Climate Variability and Predictability (CLIVAR) and International Ocean Carbon Coordination Project (IOCCP).

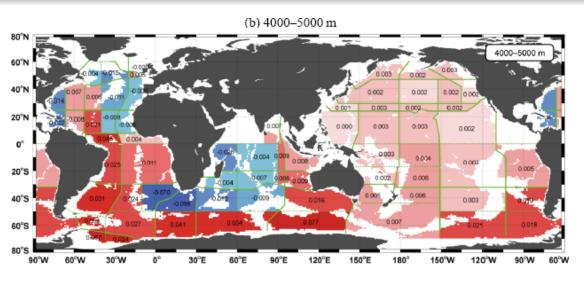


### **Data distribution**



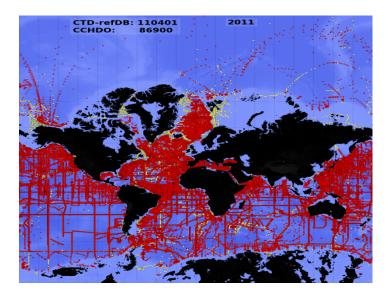


## Contribution



#### **Deep Water Warming**

Deep water has been warmed by ca. 0.003 – 0.01 /decade in the Oceans. This suggests the change in the deep water formation rate in the southern Oceans, which could affect the long-term climate change.



#### Argo Reference Database

The free-moving nature of profiling floats means that most float measurements are without accompanying in-situ "ground truth" values for absolute calibration (such as those afforded by shipboard CTD measurements). Therefore Argo delayed-mode procedures for checking sensor drifts and offsets in salinity rely on reference datasets and statistical methods. .

PICES

## **Data Synthesis in the Pacific**

## PACIFICA is ···

GROUP ON EARTH OBSERVATIONS


An international collaborative activity under the umbrella of (North Pacific Marine Science Organization)

- to create a synthesized data base (PACIFICA) of watercolumn CO<sub>2</sub> related parameters such as DIC, TA, pH(total), oxygen, nutrients, CFCs and salinity,
- for the North and the South Pacific, and their marginal
   seas, that has gone through a 2<sup>nd</sup>-level quality control.

[1] Crossover analysis parameter by parameter
[2] Evaluation of systematic offset by inversion
[3] Assignment of the offset by WG by considering not to erase real temporal change from oceanographic points of view
[4] Adjustment of offsets



#### Data collection – total of 247 cruises



Datasets of post-WOCE cruises that include high-quality carbon system data (DIC, TA, pH) with hydrographic/chemical data including DO and nutrients. Many of these datasets also include data of transient tracers such as 14C, 14C and CFCs.
 Datasets that include carbon system measurements that are not in GLODAP.



2000 2001

2003

2003

2004 2005

2006 2007 2008 2009

2010 2011 2012



# Summary

## Global Ocean Observations by Argo and Repeat Hydrography work well so far.

- •Networks are well designed through the international agreement.
- •Data has been opened soon enough or at the appropriate time and various kinds of data and products are well distributed.
- •Outcomes from observations have been contributed to the society.
- Expansion of Argo is planned.

Maintenance of networks is highly required.