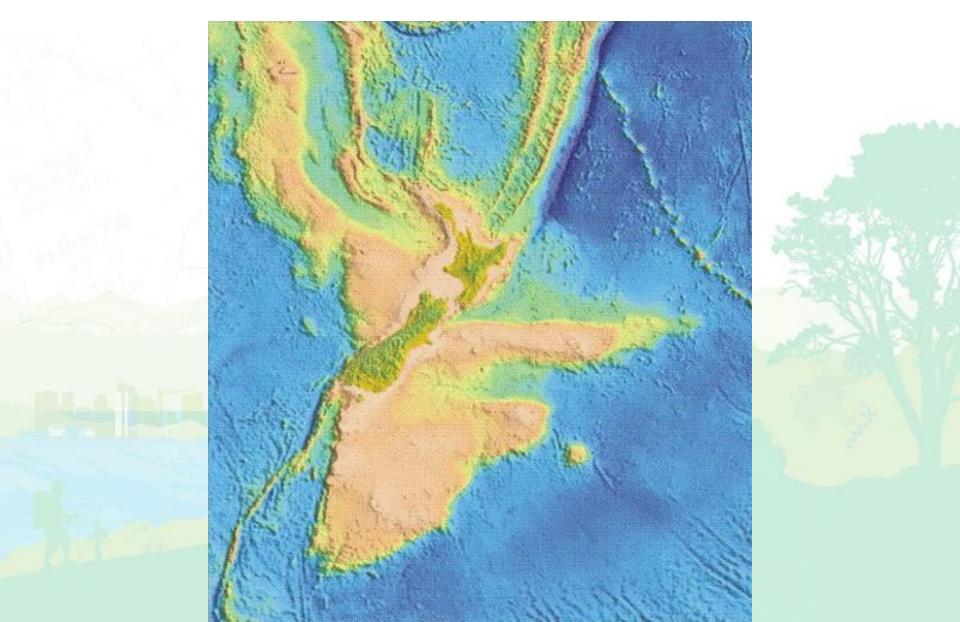




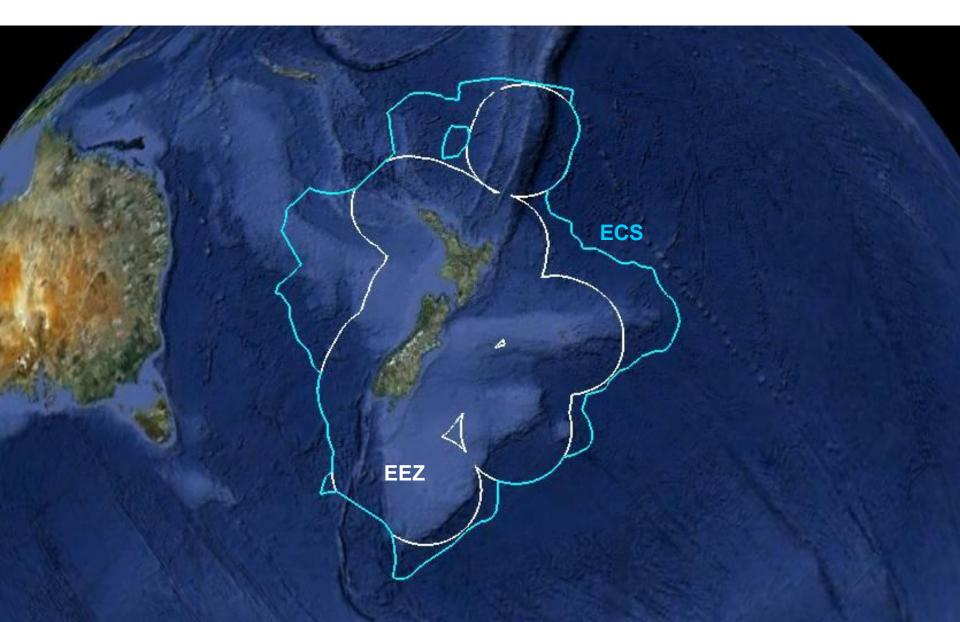
#### **The New Zealand Context**





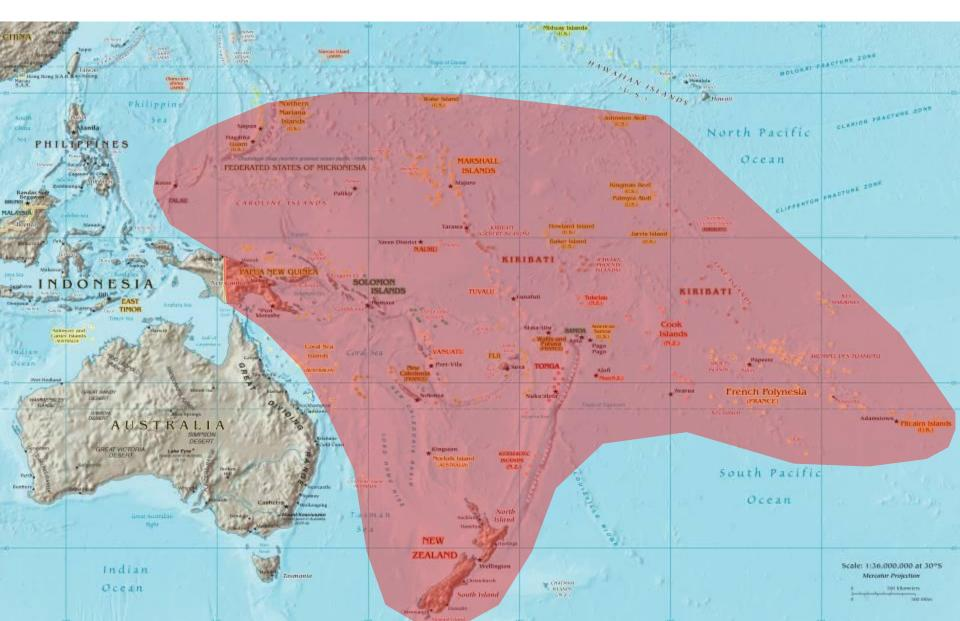
#### **The New Zealand Context**





#### **The New Zealand Context**





# **Contributing to GEOSS: MetService**



#### **Data Exchange in South Pacific**

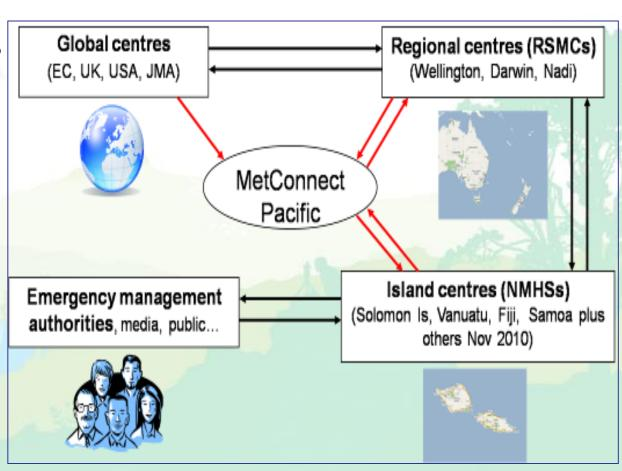
Now: RTH on GTS

Future: DCPC on WIS

#### **Critical Gap Filling**

•Severe weather forecasting and disaster risk reduction demonstration project (SWFDDP)

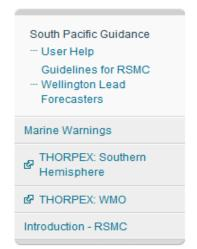
MetConnect Pacific



#### **Contributing to GEOSS: MetService**








#### South Pacific Guidance

For Severe Weather Forecasting and Disaster Risk Reduction Demonstration Project (SWFDDP). Issued at: 02:52:10 Feb 2010 UTC

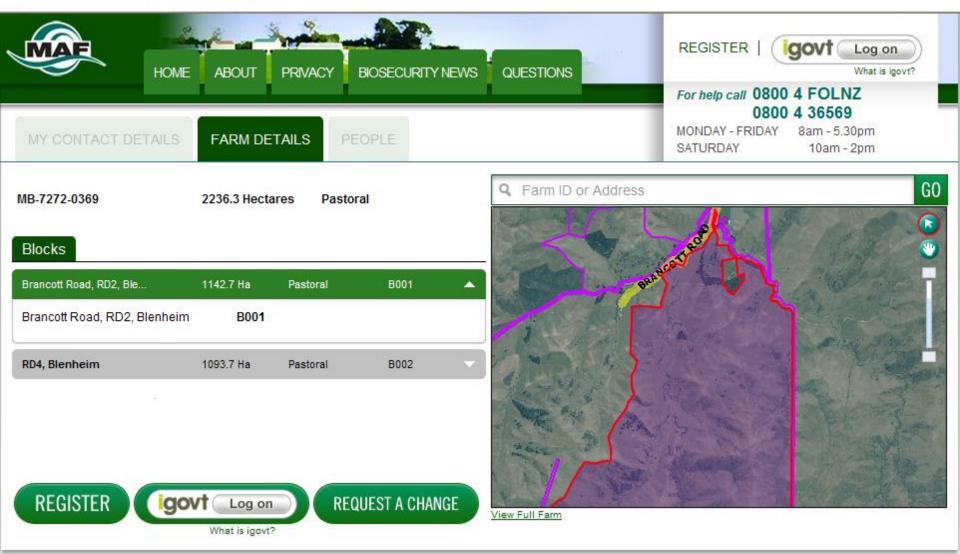
Valid at: 12:00 09 Feb 2010 UTC

Active monsoon trough lies from north Queensland to TC Pat near the southern Cook Islands. TD10F lies just north of Samoa.



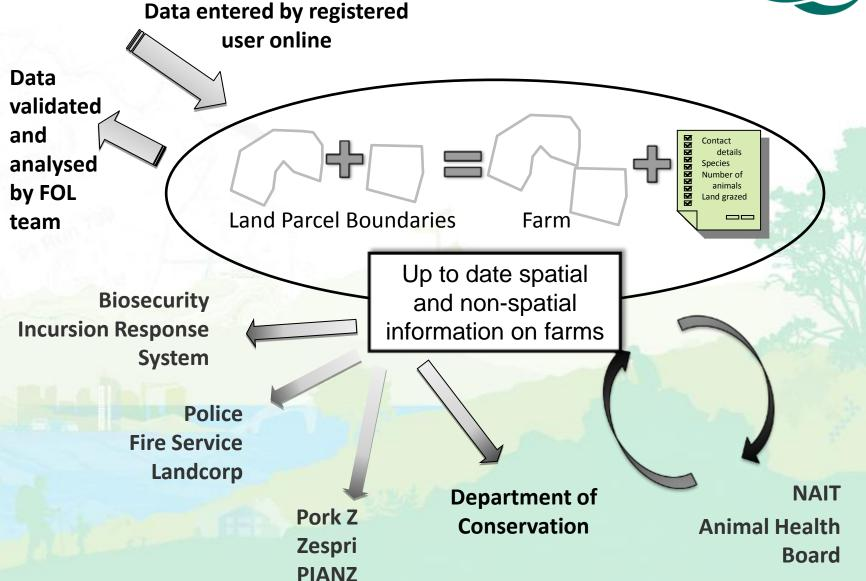
## **Contributing to GEOSS: MAF**





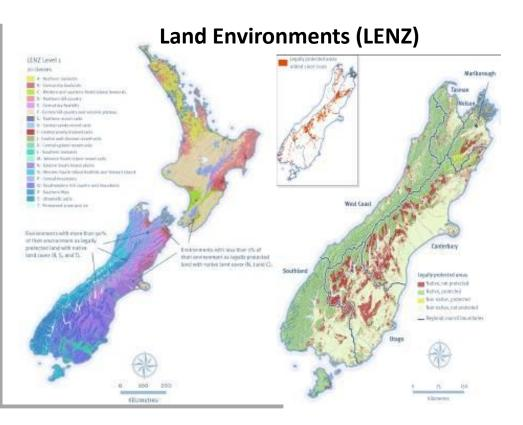
# **Contributing to GEOSS: MAF**



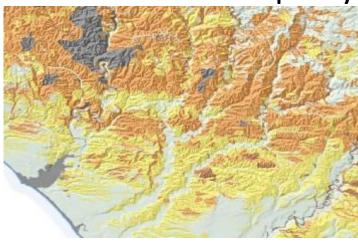


# **Contributing to GEOSS: Ministry for the Environment**









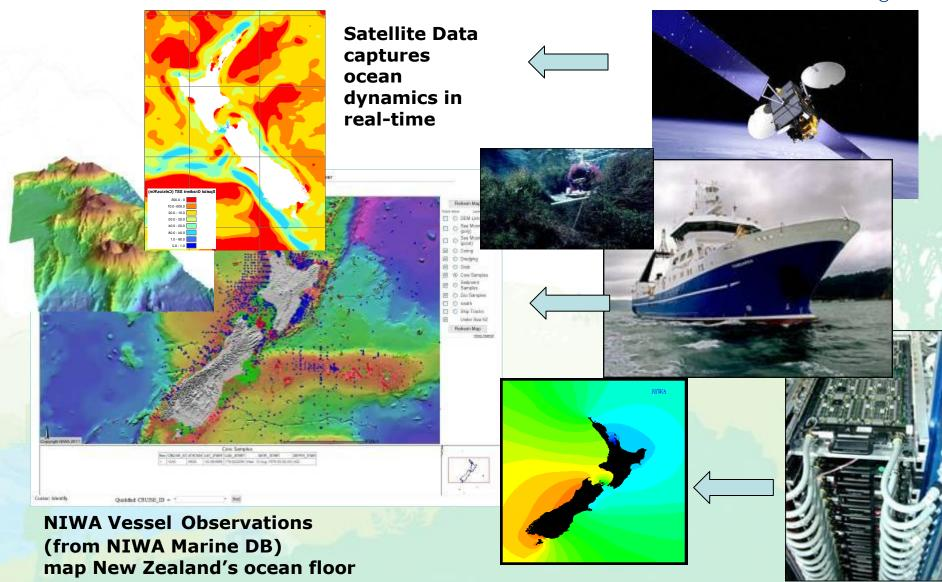
- 1/3<sup>rd</sup> of NZ is dedicated to protecting biodiversity (highest in the OECD)
- Protected areas increased
  3.4% between 2006 and
  2009

**Land Cover Database (LCDB)** 



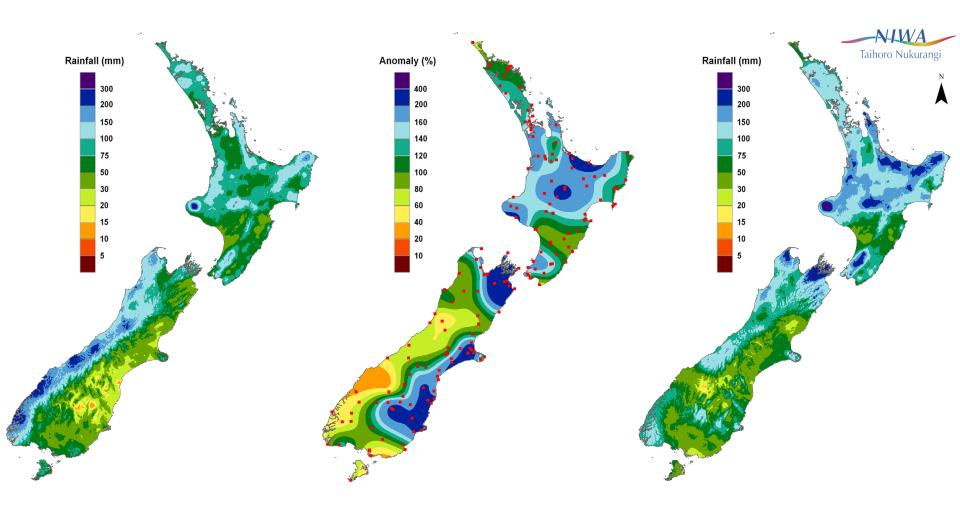
## **Ocean Observations and Modelling**





Supercomputer models currents, waves, tides

# **Sensor Network: Water Resource Maps**



Average Rainfall, 9am 31/05 to 9am 15/06 (Based on the historical average) Rainfall Anomaly, 9am 31/05/2010 to 9am 15/06/2010 Observed Rainfall, 9am 31/05/2010 to 9am 15/06/2010

http://climate-explorer.niwa.co.nz

#### **Contributing to a Global SDI**



#### **Global New Zealand**



Executive Committee - Oceania Representative

Co-Chair - Data Sharing Working Group









#### Digital Earth and Technology

2 - 4 September 2012 Wellington New Zealand

www.digitalearth12.org.nz







Our geospatial strategy: www.geospatial.govt.nz

Thank you

