The advanced ocean floor network in the Nankai Trough seismogenic zone

Yoshiyuki KANEDA DONET GROUP

Department of Oceanfloor Network System Development for Earthquakes and Tsunamis

DONET

Japan Agency for Marine-Earth Science ant Technology

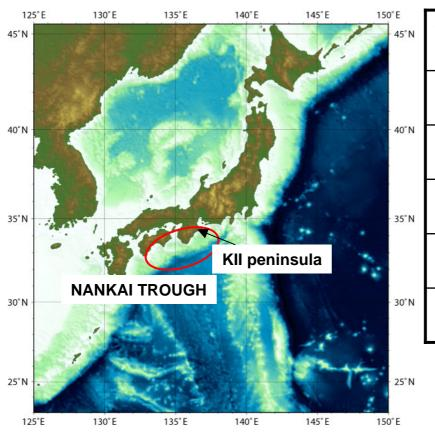
JAMSTEC





Previous research in the Nankai trough

Historical EQs. in the Nankai trough



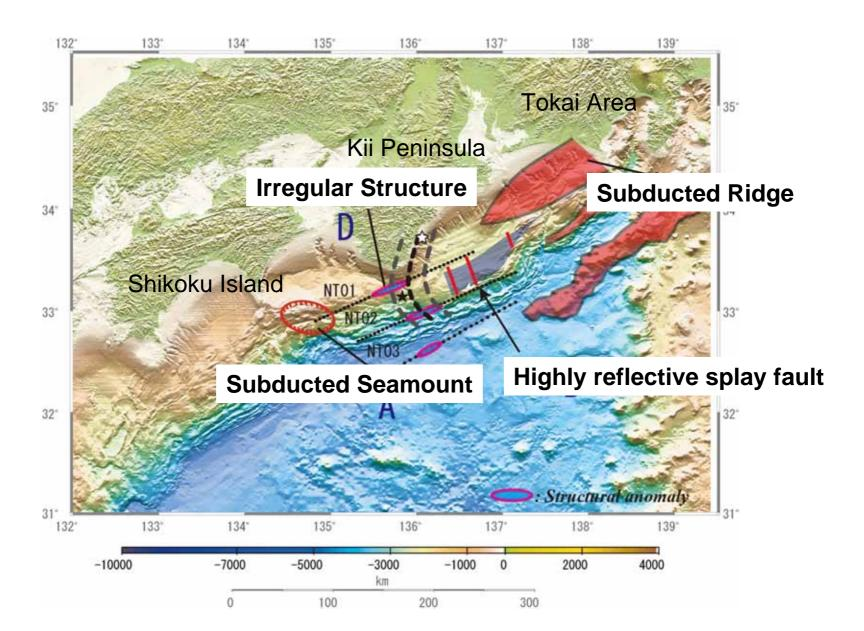
year	age	A	В	O
1605	KEICHO _	~	4	?
1707	HOUEI _	\$	\$	4
1854	ANSEI	~	4	~
1944	SYOWA	-	ł	
1946	SYOWA _	-		

A;Nankai EQ.

B;Tonankai EQ.

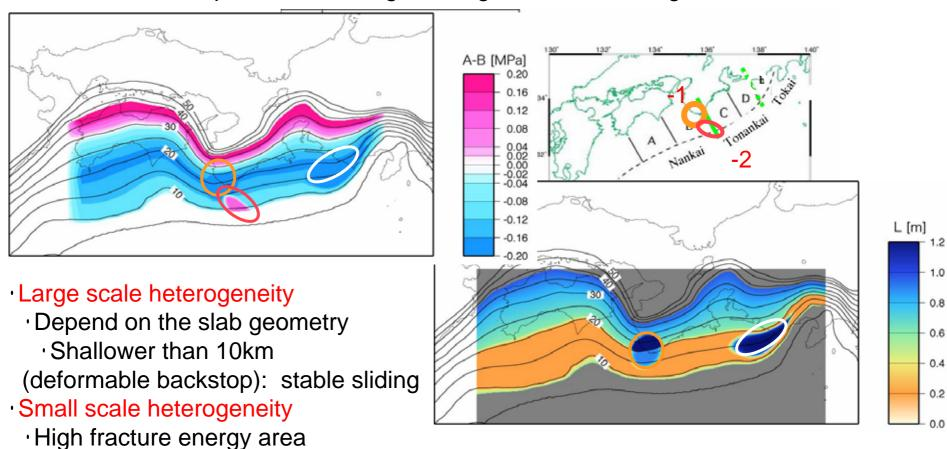
C;Tokai EQ.

Distribution of significant deep structures along the Nankai Trough



Model of Mega-Thrust EQ. recurrence cycle simulation

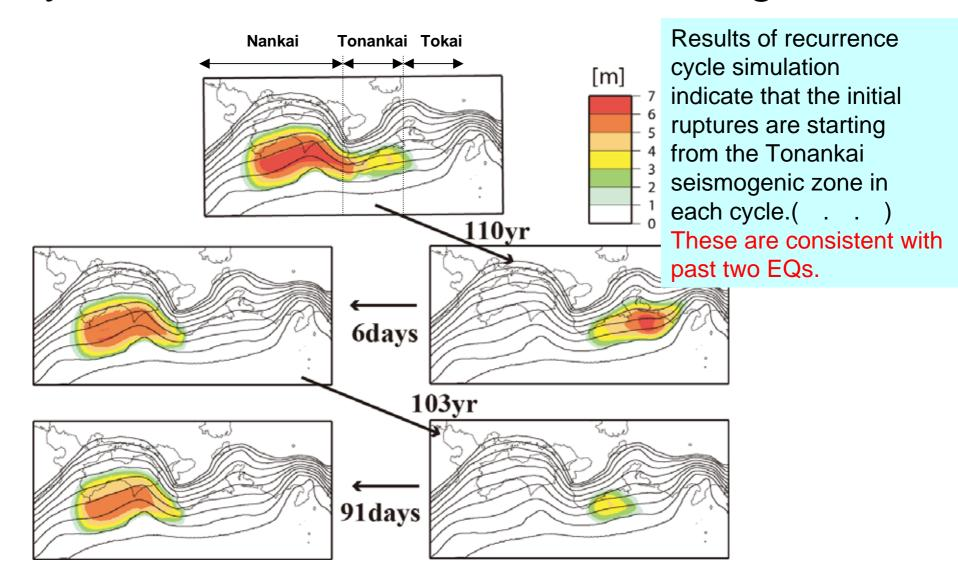
Simulated earthquake history and distribution of co-seismic slip as obtained by the numerical simulation which includes heterogeneous frictional property based on the deep structures imaged along the Nankai Trough



• Effective normal stress (+200MPa) & L(max: x 5.0)

- ·Stable sliding area
 - $\cdot b = 0.0$


The results of mega-thrust EQ. recurrence cycle simulation in the Nankai trough



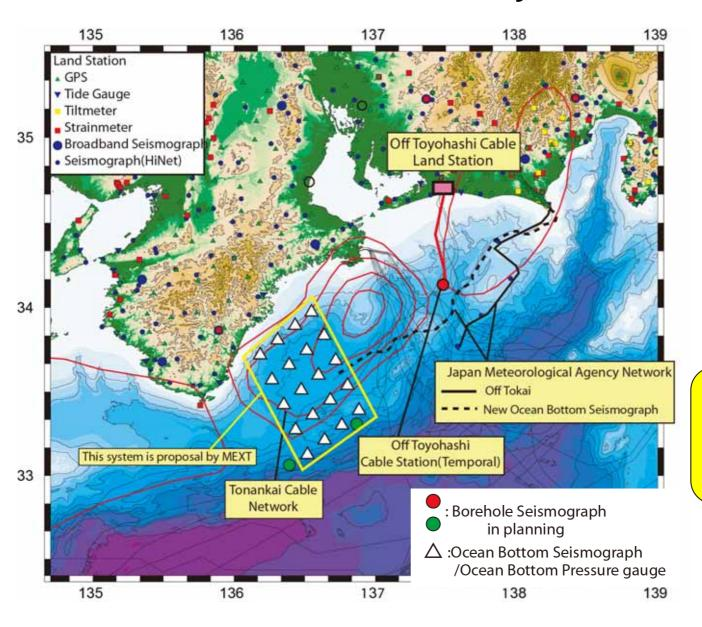
Advanced Ocean Floor Cable System

Outline & Concept

Image



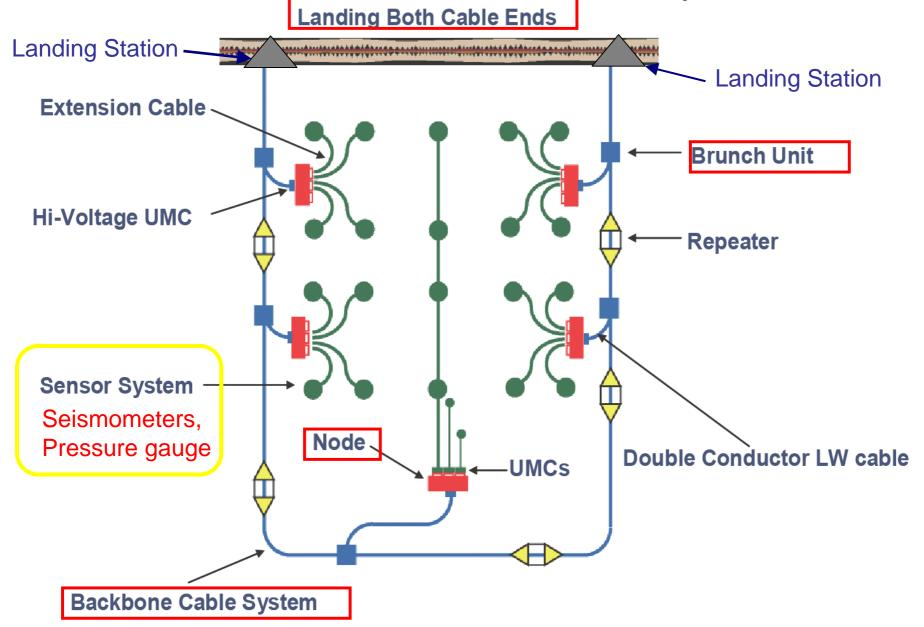
Ocean floor cable network system as MEXT project



Sensors

- 20 Seismometers
- 20 Pressure gauges

Outline of ocean floor cable system



System Concept


'Redundancy, Extension and advanced maintenance system using the looped cable system, Node, Brunch unit and the ROV/AUV etc.

Keywords: Landing both cable end, Node, Brunch unit

Data Application

- 'Speedy evaluation and notification for earthquakes and tsunamis.
- 'Provide observed data such as ocean floor deformation derived from pressure gauges to improve the simulation and modeling researches about the megathrust earthquakes. (**Data assimilation**)
- 'Understanding of the interaction between the crust and upper mantle around subduction zone.

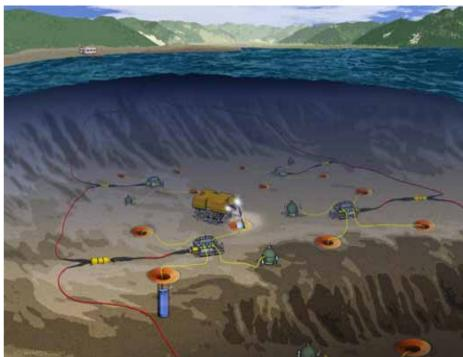
Maintenance systems of JAMSTEC

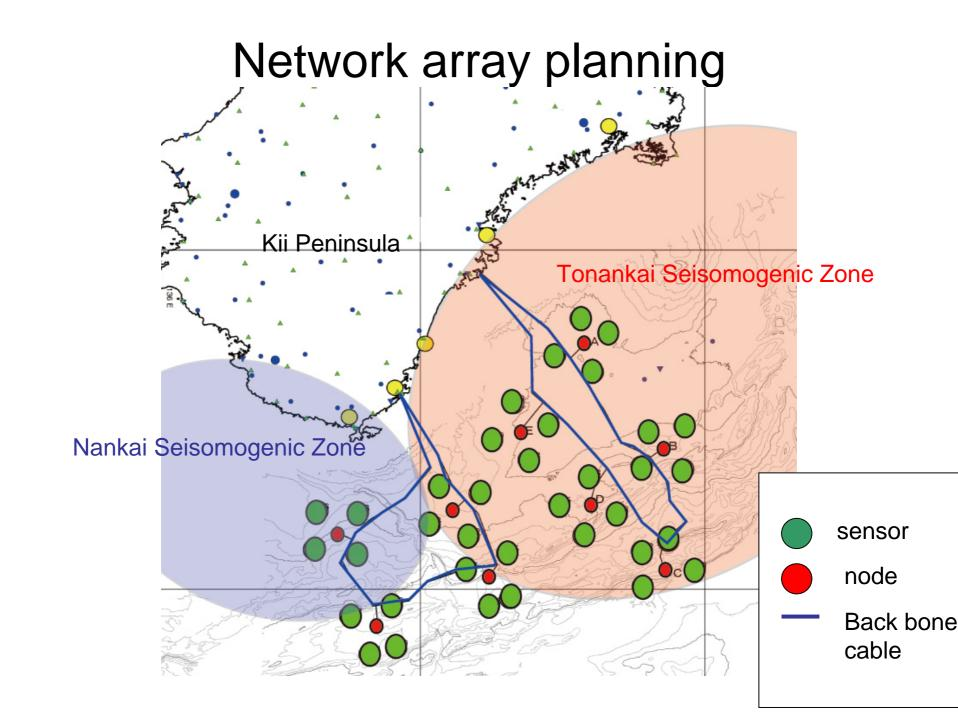


Advanced Ocean Floor Cable System

Network Array Planning

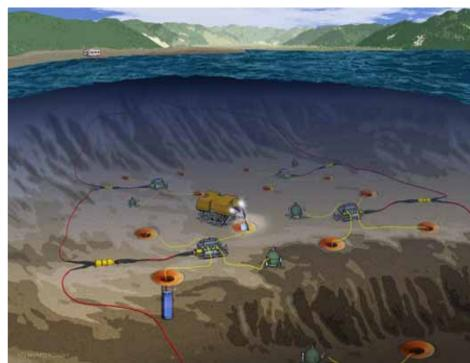




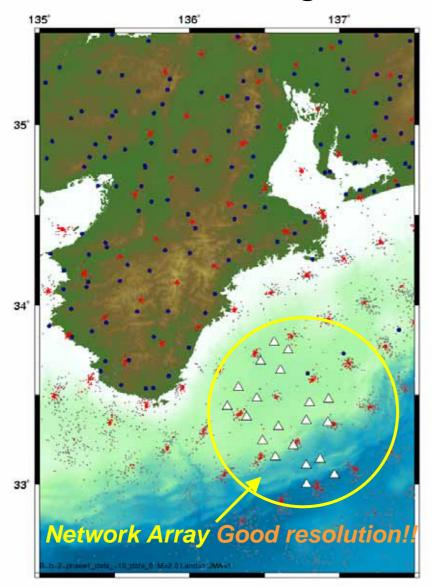


Advanced Ocean Floor Cable System

Image

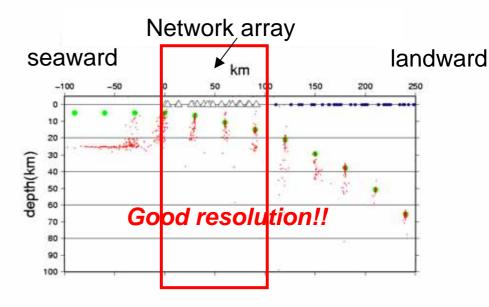


The resolution test of hypocenter determination using oceanfloor network

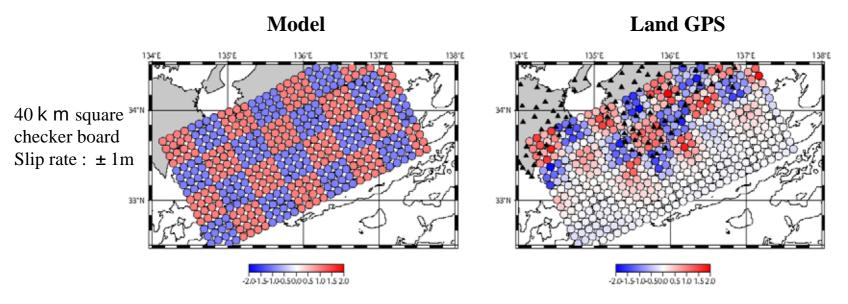


Sources: located on plate boundary: Network sensor

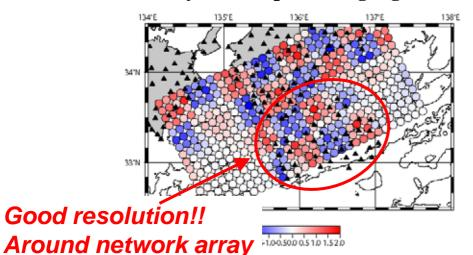
The network array improves the resolution of hypocenter determination



The checker board test for offshore geodetic data analyses



Ocean network system(36 pressure gauges)+ Land GPS



: Land GPS and Pressure gauge

Resolution

·Land GPS:

horizontal; 1mm

vertical; 3mm

Pressure gauges: 10mm

Advanced Ocean Floor Cable System

Sensors

- 1) Multi seismometers for
 - Broad band phenomena
 - Strong Motion
 - · Micro EQs.
- 2) Precise pressure gauges for
 - Tsunami
 - Ocean floor deformation
- 3) Data storage function at the trouble

Under development

- * Precise ocean floor deformation monitoring system
- *Advanced in lined sensor cable system

Sensors



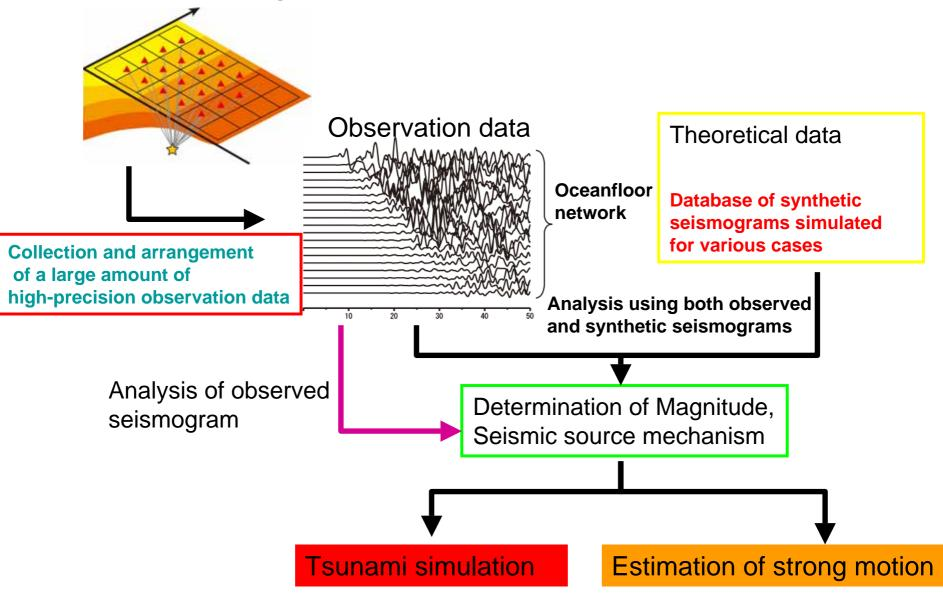


Other

Experiment institution -Sensors test as pre study-



Flow of semi real-time analyses using ocean floor network data

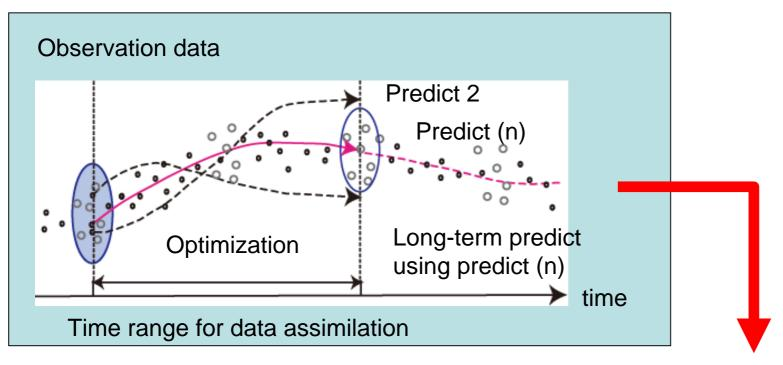


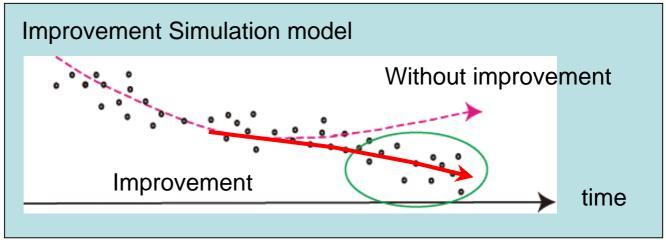
Improve the simulation model

Data assimilation:
using pressure gauge data as
ocean floor deformation monitoring

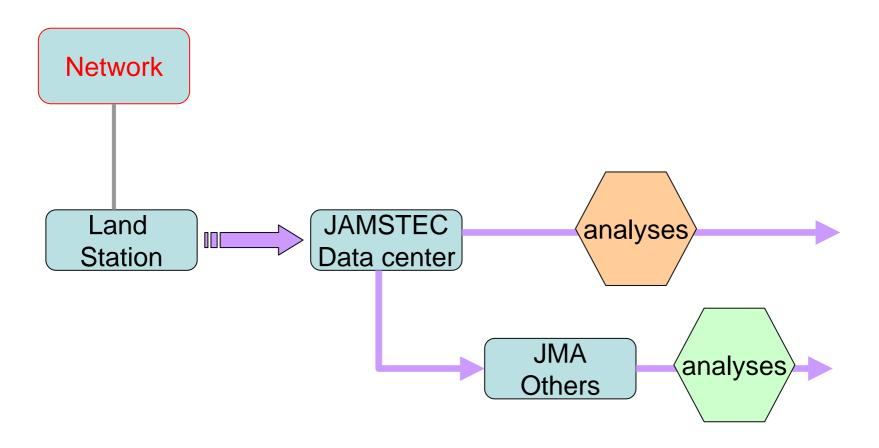
Keyword: Long term observatory

Data assimilation






Network data flow

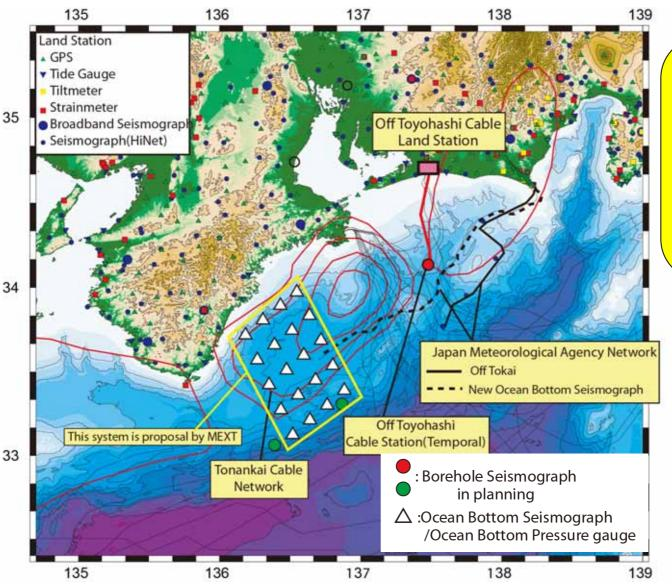


Advanced Ocean Floor Cable System

Image



Ocean floor cable network system



Sensors

- 20 Seismometers
- 20 Pressure gauges

Project

FY2006-FY20094 years

System Concept

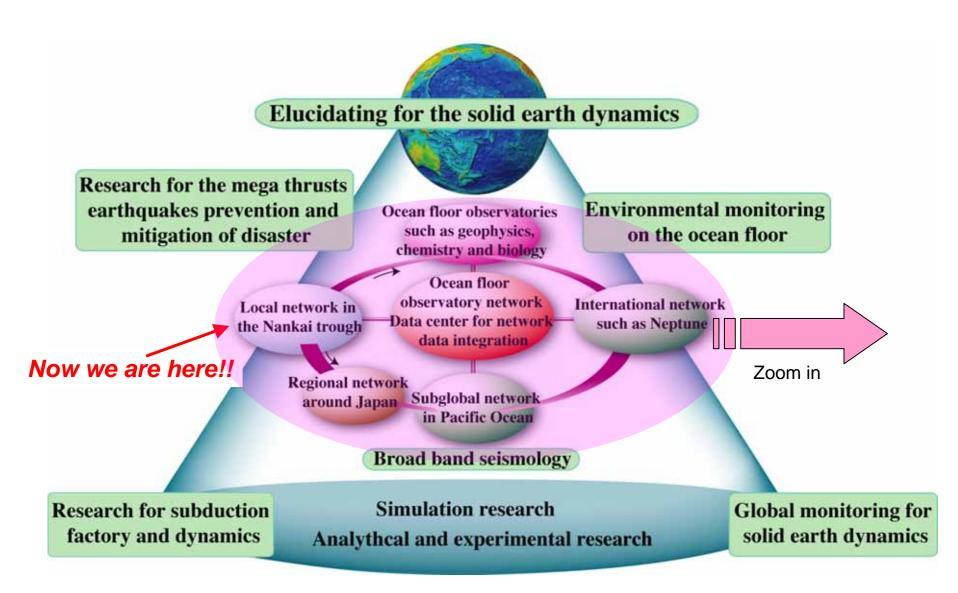
'<u>Redundancy</u>, <u>Extension</u> and advanced maintenance system using the looped cable system, junction boxes and the ROV/AUV etc.

Keywords: Landing both cable end, Node, Brunch unit

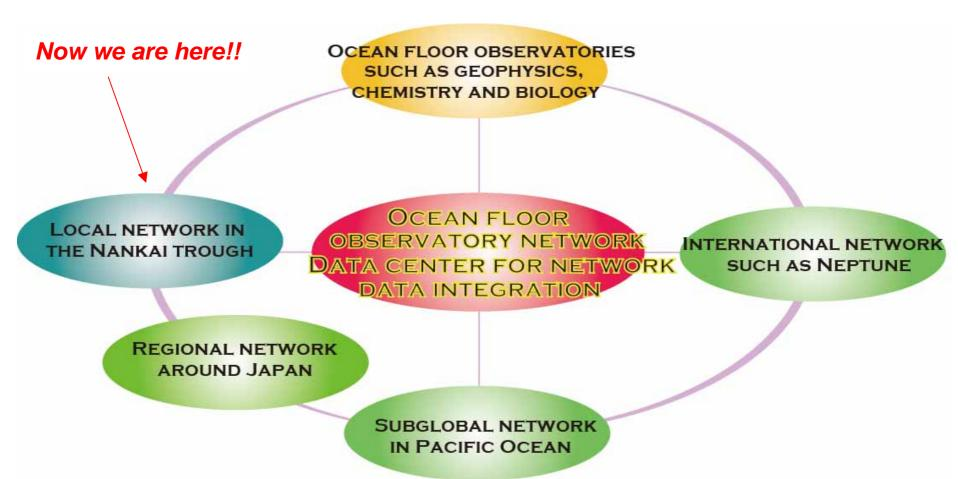
Data Application

- 'Speedy evaluation and notification for earthquakes and tsunamis.
- 'Provide <u>observed data such as ocean floor deformation</u> derived from pressure gauges to <u>improve the simulation and modeling researches</u> about the megathrust earthquakes.
- '<u>Understanding of the interaction between the crust and upper mantle</u> around subduction zone.

Future Network for Geosciences



Future Network for Geosciences



Total geosciences network image -Integration of multi-spheres data-

